American Deserts

Photography and Production



10. 2009 California

Music : Ennio Morricone

Automatic advance

This show illustrates the natural beauty of the deserts in the American southwest, covering the states of

Arizona, California, Colorado, Nevada, New Mexico and Utah

See if you recognize the following places

Arches Black Canyon Bryce Canyon Canyon de Chelly

Canyonlands Cedar Breaks Death Valley Grand Canyon Mesa Verde Monument Valley Valley of Fire Zion






Don't they remind you of your favorite western movies

This land is grand



Monument Valley at sunset





Black Canyon

Grand Canyon



Canyonlands looks equally grand

Want to get down to the bottom of a canyon?

Try Canyon de Chelly - it is accessible and beautiful






The colorful Navajo sandstone formation

I am sure you know the red color is due to the soil's iron content

iron + air + water = rust

Remember your high school chemistry?






Looks like this valley is on fire – it is so named Valley of Fire



This place near the Arizona-Utah border is called wave

It is a paradise for photographers

Would be a good place to play hide and seek





Delicate carving of the soft sandstone by wind and water





A massive display of nature's carvings in Bryce Canyon

Looks too fragile to lean on




Better pray they don't crumble when you are down there





Balance rock





Three wise men

Pharaoh talking to a veiled woman



Round the clock sentry



King Kong's hand



No Match

The famous Delicate Arch

Arches National Park





Small one :

a natural window

Life of an arch / natural bridge (from left to right)



A hole is formed by erosion



Over thousands of years the hole enlarges, forming a natural bridge



The bridge gets too thin and finally collapses

Notice two new holes are developing

Sand particles are produced by rock erosion Over millions of years, they are piled together by wind into Sand Dunes





This one can swallow you


small one



Big one

Did people actually live here?

Yes, this land has been home to Native Americans for thousands of years



This dwelling ruin in Mesa Verde is well preserved

They left behind these petroglyths



This spectacular view from Angel's Landing in Zion is your reward for hiking uphill for 3 hours



It does not look all dry and dead from here



There are even trees (Checker Board in Zion)



There were trees back million of years ago

The Petrified Wood is the evidence







This living cedar at Cedar Breaks is more than 1,000 years old



The giant Saguaro Cactus is a symbol of these deserts





Cactus flowers are beautiful close up But watch out for those spines





Spring wildflower blossom forms a yellow carpet in Death Valley



Some of the Wild flowers in the region

Indian paint-brush

Desert 5 spots







Heard of Columbine ?

It is the name of the state flower of Colorado





Even these unknown species are equally beautiful








I am sure you don't mind these little creatures

Remember this is the wilderness





Trees thrive along riverbanks




There must be water under the dry soil



Plenty under the leaking roof of this cave



So there is water between these rocks





or on top of this mesa

It is a living desert

The End

kenchanimages@gmail.com